Air Monitoring Summary Tables

The table below summarizes monitoring data collected using EPA's Viper wireless remote monitoring system.

Project Name: H2S in South and North Carolina

From: 6/30/21 To: 6/30/21 12:00 AM 11:59 PM



Tom Steven Rd									
Instrument	Analyte	ATSDR MRL Exceedance?	Number of Readings	Number of Detections	Concentration Range	Period Average	ATSDR MRL		
SPM Flex 1	H2S	No	27422	10382	0 - 9 ppb	1.12 ppb	70 ppb		

Catawba River									
Instrument	Analyte	ATSDR MRL Exceedance?	Number of Readings	Number of Detections	Concentration Range	Period Average	ATSDR MRL		
SPM Flex 2	H2S	No	26518	9524	0 - 7 ppb	0.79 ppb	70 ppb		

Catawba Express									
Instrument	Analyte	ATSDR MRL Exceedance?	Number of Readings	Number of Detections	Concentration Range	Period Average	ATSDR MRL		
SPM Flex 3	H2S	No	27391	10685	0 - 90 ppb	4.44 ppb	70 ppb		

Notes:

Hydrogen sulfide concentrations presented in this data summary table are converted from parts per million, the instrument readout units, to parts per billion.

ATSDR MRL Agency for Toxic Substances and Disease Registry Minimal Risk Level - Acute Exposure (<14 days)

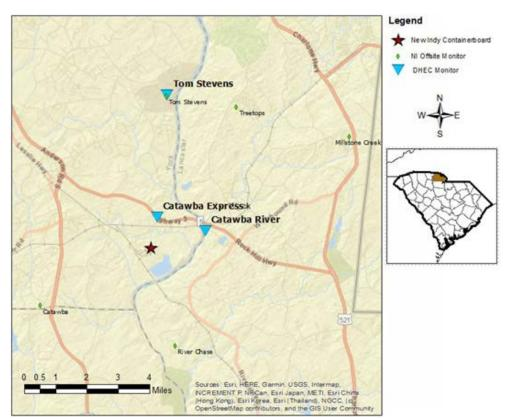
H₂S Hydrogen Sulfide

hr Hour

ppb Parts per billion

MRL Exceedance Defines if the 24-hr TWA exceeded the MRL at any time during the period of this report

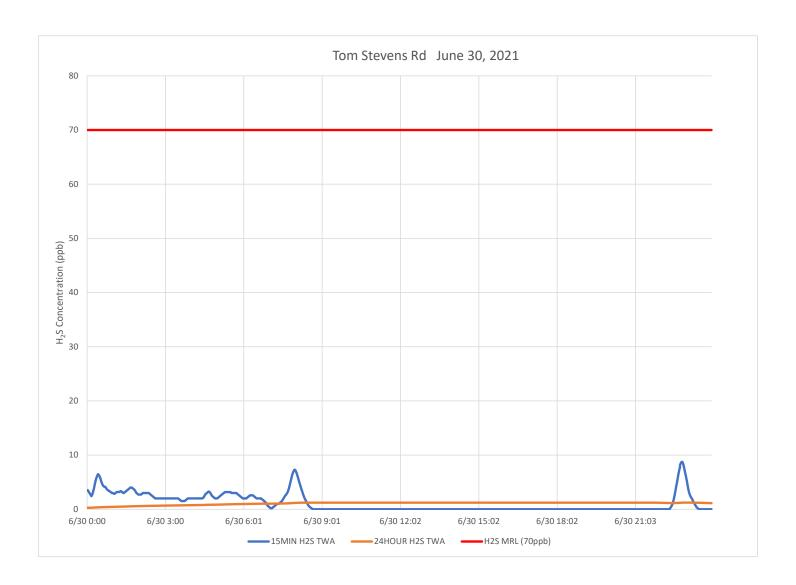
SPM Single Point Monitor TWA Time Weighted Avergage



H₂S in South Carolina

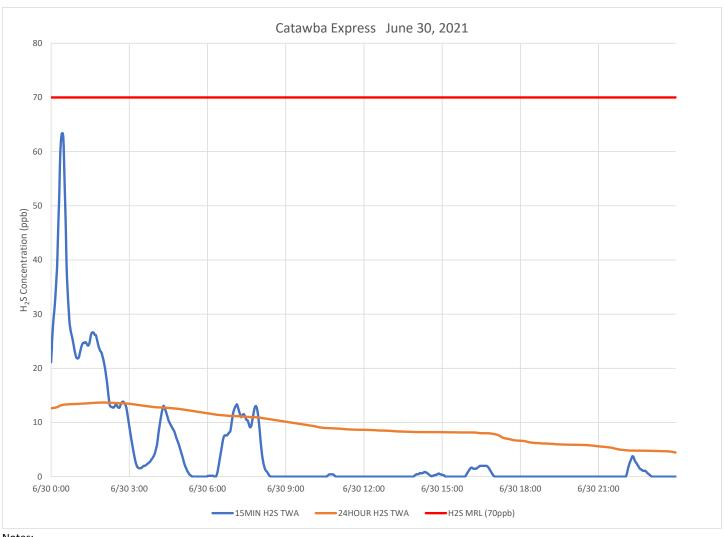
Hydrogen Sulfide 15-min and 24-hr Time Weighted Graphs

Predominant winds for this period were from the west southwest to south southwest.



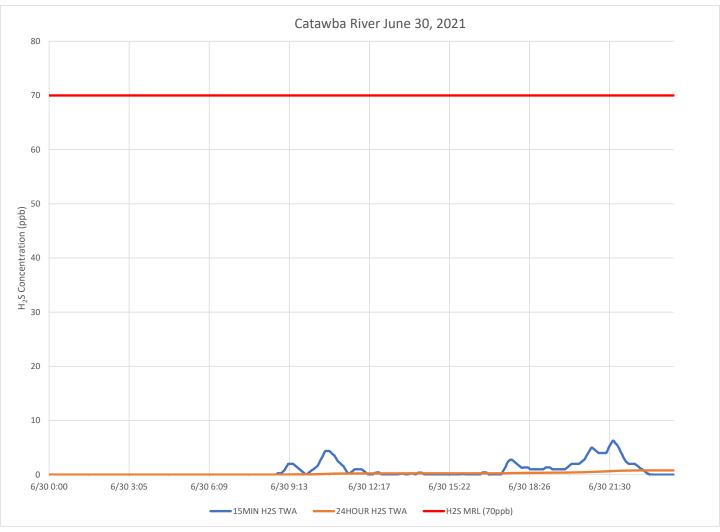
Notes:

Time is Eastern Daylight Time H₂S – Hydrogen Sulfide MIN – Minute MRL – Minimal Risk Level ppb – Parts per billion



Notes:

Time is Eastern Daylight Time H₂S – Hydrogen Sulfide MIN – Minute MRL – Minimal Risk Level ppb – Parts per billion



Notes:

Time is Eastern Daylight Time H₂S – Hydrogen Sulfide MIN – Minute MRL – Minimal Risk Level ppb – Parts per billion